

City of Vancouver Zoning and Development By-law Community Services, 453 W. 12th Ave Vancouver, BC V5Y 1V4  $\cong$  604.873.7344 fax 873.7060 planning@city.vancouver.bc.ca

# CD-1 (26)

2105 West 32nd Avenue 4615-4675 Arbutus Street By-law No. 4078

*Effective November 7, 1963* (Amended up to and including By-law No. , dated )

## BY-LAW NO. <u>4078</u>

### A By-law to amend By-law No. 3575 being, the Zoning and Development By-law

## THE COUNCIL OF THE CITY OF VANCOUVER in open meeting assembled, enacts as follows:

- 1. The Plan attached to and forming an integral part of By-law No. 3575 and designated as the "Zoning District Plan" and marked as Schedule "D" to said By-law is hereby amended according to the plan marginally numbered Z-66-F annexed to this By-law and marked as Schedule "D" hereto, and in accordance with the explanatory legend, notations, references and boundaries designated, described, delimited and specified in particularity shown upon said plan annexed hereto; and the various boundaries and districts shown upon the plan hereto annexed respectively are an amendment of and in substitution for the respective districts, designated and marked on said Schedule "D" of said By-law No. 3575 insofar as the same are changed, modified or varied thereby, and the said Schedule "D" annexed to said By-law No. 3575 shall be deemed to be and is hereby declared to be amended accordingly and the said Schedule "D" attached to this By-law is hereby declared to be and shall form an integral part of said plan marked as Schedule "D" to said By-law No. 3575, as if originally incorporated therein, and shall be interpreted accordingly.
- 2. This By-law shall cone into force and take effect on and after the date of the final passing hereof.

DONE AND PASSED in open Council this 7th day of November 1963.

(sgd) Ald. M.E. Linnell ACTING MAYOR

(sgd) R. Thompson CITY CLERK

This By-law received:

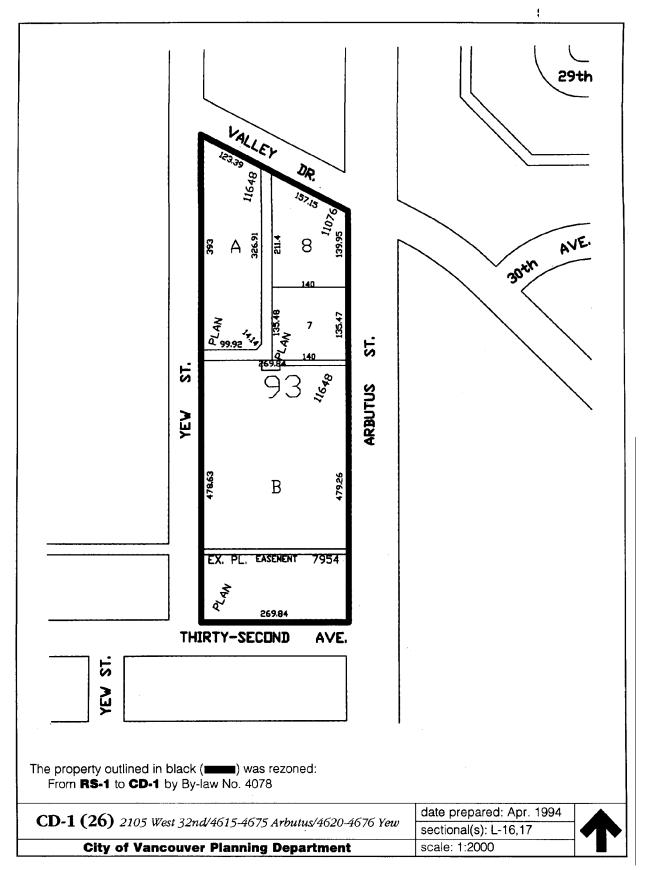
1st Reading	- November 7, 1963
2nd Reading	- November 7, 1963
3rd Reading	- November 7, 1963

(sgd) R. Thompson CITY CLERK

"I hereby certify that the foregoing is a correct copy of a By-law duly passed by the Council of the City of Vancouver on the 7th day of November, 1963, and numbered 4078.

Signed as per copy in binder

CITY CLERK"



APH 77 1951

)

# CITY OF VANCOUVER

#### SPECIAL COUNCIL - - - - - - - - April 17, 1961.

#### PUBLIC HEARING

A Special Meeting of the Council of the City of Vancouver was held on Monday, April 17, 1961 in the No.1 Committee Room, City Hall at approximately 2.15 p.m.

Present at<br/>Roll Call :Aldermen Emery, Fredrickson, Linnell,<br/>Moffitt, Rathie, Street, and Wilson.Alderman Adams arrived at approximately<br/>2.35 p.m.<br/>Alderman Atherton arrived at approximately<br/>3.15 p.m.Absent:His Worship Mayor A.T. Alsbury<br/>Alderman Baker

Clerk to the Council: Chas. Baldwin.

#### Presiding Officer

Noved by Alderman Fredrickson, Seconded by Alderman Rathie, THAT Alderman Wilson be appointed to the Chair in the absence of His Worship the Mayor.

# Committee of the Whole

Loved by Alderman Street, Seconded by Alderman Rathie, THAT the Council do resolve itself into Committee of the Whole. Alderman Wilson in the Chair, to consider proposed amendments to the Zoning and Development By-law.

# REZONING APPLICATIONS

The Chairman called on any persons present who wished to speak to the proposed amendments to the Zoning and Development By-law and representations were therefore made, more particularly with reference to the application by the Canadian Pacific Railway Company to rezone certain portions of the former Quilchena Golf Course site from the present one family dwelling district to a comprehensive development district.

During these representations, Alderman Street was excused from the meeting to attend to other business.

Following the aforementioned representations and after considering reports of the Town Planning Commission and the Technical Planning Board, together with other material relevant to the matters under consideration, the applications in question were disposed of as follows:

		i
. 7 (204		
Spe c:	al Council (Public Hearing) April 17, 1901 4	
	From: C-1 Commercial District To: RS-1 One Family Dwelling District.	
be Te	approved in accordance with the recommendation of the echnical Planning Board and the Town Planning Commissioner.	Į.
	- Carried	
7. Ar <u>Wa</u>	rea Between 49th Avenue, Elliott Street, averley Avenue and Clarendon Street	
re ar	oved by Alderman Rathie, THAT the application of the Director of Planning to zone Lot 3, Ex. S.170', Blk.C.D. & E. NW2 D.L. 336, the rea between 49th Avenue, Elliott Street, Waverley Avenue od Clarendon Street,	
	From: RS-1 One Family Dwelling District To: CD-1 Comprehensive Development District	
Te 15 sh	<u>approved</u> in accordance with the recommendation of the chnical Planning Board, it being noted that this development for Senior Citizens only, in accordance with the scheme own on the Central Mortgage and Housing Corporation's sketch ans dated September, 1960.	
	- Carried.	
	st side Knight Street between 23rd & 24th Avenues	
Lo	ved by Alderman Atherton, THAT the application of the Director of Planning to rezone ts 9-16 incl., Block 12, D.L.301 located on the West side ight Street between 23rd and 24th Avenues,	
	From: RS-1 One Family Dwelling District To: C-2 Commercial District	
Tee be: the in the	<u>approved</u> in accordance with the recommendation of the chnical Planning Board and the Town Planning Commission, it ing noted that the reason for this application is that in e submission of the Zoning and Development By-law No.3575 June 1956, an error occurred on the Zoning map whereby e above lots were inadvertently rezoned to an RS-1 One nily Dwelling District from a C-2 Commercial District.	
	- Carried.	
J4I	ea Bounded by Yew Street, Arbutus Street, nd Avenue and a New Road: Corner Arbutus Street and a New Road:	
<u>N/S</u>	32nd Avenue between Haggart and Yew Streets.	
1.1011	e Council considered an application from D.P. Sheppard, ager, Real Estate Department, Canadian Pacific Railway rezone	
	Lots 1 - 12, Block 93, D.L.526 Bounded by Yew Street, Arbutus Street, 32nd Avenue and a new road, and Lot 13, Block 92, D.L. 526 Situated on the N/W corner Arbutus Street and a new road, and	4
	Lot 3, Block 94, D.L. 526 Situated on the N/s 32nd Avenue between Haggart and Yew Streets	
	As shown on the plans submitted by the Canadian Pacific Kailway Company, as an unapproved subdivision plan.	
/ _		n (netterska)

A superior of the second s Wither sectors. \*##2 \*\*\* S. SALANS 437 Man 2 the second tends to the Robert Lands April 11th, 1961 APR 11 1981 and Other Matters (contid.) Parks Matters (contid.) Hational Fration submitted for Council consider-Pacific National Exhibition enquiring upy space in the 1961 Exhibition as ation whether MR.S the space would be \$637.50, being the ac OP. disistration points out the cost of the dis-193.90. play las Com Co. 37 Noved by Ald be taken this year by the Council to have a stion City display in 1961 Antibition. atter be referred to the Special Committee of Noved by Ald. his : Council re Jurisdiction: Boards and daalo à. Noved by Ale. B to an standing abled for one CLMID vote resulted and was decided by vote of His Vorehip the Mayor against the motion. The motion was, therefore, declared LORT. sentid.

- Providence of the second

C. Martin

AFR 1961 Special Council (Public Hearing) April 17, 1961 . . .

(4) That the Canadian Pacific Railway Company furnish an undertaking satisfactory to the Director of Planning that the electrical and telephone services to the lots in Lot 3. Block 94, D.L. 526 (the strip of land lying immediately south of the park between Yew and Haggart Streets and 32nd Avenue) will be placed underground without expense to the City.

Moved by Alderman Fredrickson, THAT this application be referred back to the Technical Planning Board to take into consideration the stated objections by those attending this Public Hearing together with any successions which have been offered by the Aldermen with any suggestions which have been offered by the Aldermen and report back to the Council within thirty days.

A recorded vote was called on this motion with the following


FOR

Alderman Adams Alderman Emery Alderman Fredrickson Alderman Linnell Alderman Moffitt

AGAINST

Alderman Atherton Alderman Rathie

As a result the motion was declared



144

In respect of this subject several of the members of Council then took occasion to express their views as to the possible rearrangement, if any, of the allocation of space for apartments and commercial area in the proposed Comprehensive Development District.

10. Request to Amend Section 8(2) of the Zoning and Development By-law No.3575 to Conform with Section 570 of the Vancouver Charter.

At the request of the Zoning Planner the Council agreed that this item should be withdrawn.

11. To Amend the Zoning and Development By-law No.3575 -"Signs and Advertisements, Trans-Canada Highway

Moved by Alderman Adams, THAT the application of the Director of Planning to amend the Zoning and Development By-law No.3575, in accord-ance with a draft amendment, to provide special regulations for signs and advertisements for a distance of approximately 1 000 ft. in depth on either side of the Trans Consde Highwa 1,000 ft. in depth on either side of the Trans-Canada Highway,

be approved.

- Carried.

In this connection it was noted that the application had been approved by the Technical Planning Board, the Town Planning Commission having given its approval with the exception that the following words be deleted as shown on Page 2 of the draft By-law.

APR 11 1961 Regular Council, April 11th, 1961 . . . .

441

1 1

The Council reconvened in No. 1 Committee Room at approximately 4:05 p.m., still in Committee of the Whole, His Worship the Mayor in the Chair, and the same personnel present with the exception of Alderman Fredericks. tion of Alderman Fredrickson.

## REPORT REFERENCE

Rezoning Application : Area in Vicinity of Yew Street and Arbutus Street 1.

a second a second

The Director of Planning explained further to the report of the Board of Administration with regard to rezoning application from the Canadian Pacific Railway Company to rezone property Yew Street, Arbutus, 32nd Avenue etc. Reference to a sketch plan of the area was made.

(See clause 1, report of Board of Administration, Building & Planning Matters, dated April 6, 1961.)

The Council recessed to reconvene in the Council Chamber.

The Council reconvened in the Council Chamber at approxi-mately 4:25 p.m., still in Committee of the Whole, His Worship the Mayor in the Chair, and the same personnel present (Alderman Fredrickson absent).

Reports of Committees and Other Matters (contid.)

IV. Property Matters (contid.)

(111) Negotiations re Sale of Property: E/S Elliott Street between 48th and 49th Avenues (S.H. Rosen and Jack Aceman) (clause 37) (contid.)

The Council further considered the matter of sale of property East side of Elliott Street between 48th and 49th Avenues and granted the request of Alderman Rathie that his motion be with-drawn. The Council again considered the motions outstanding as follows:

Moved by Ald. Emery, THAT this property be offered to S.H. Rosen and Jack Aceman through Gordon M. Thompson Ltd. for the gross price of \$135,000.00 subject to an agreement that construction will commence within six months and agreement drawn satisfactory to the Corporation Counsel.

Moved by Aid. Wilson, THAT this item be tabled one week, a copy of the Board of Administration report be furnished to Mr. Chertkow, Barrister for applicants, and the Supervisor of Property & Insurance be requested to submit a report to Council in substantiation of his valuations.

- LOST. -

The motion by Alderman Emery was then put and CARRIED. ++

442

APA 31 1051 Regular Council, April 11th, 1961 . . . . · · · · 10. Reports of Committees and Other Matters (contid.) IV. Property Matters (contid.) (iv) General Report Moved by Ald. Adams, THAT 1, 2, 3, 4, 5, 6, 7, 8, 9, 10, 11, 12, 13, 14, 15, 17, 18, 19, 20, 21, 22, 23, 24, 25, 26, 27, 28, 29, 30, 31, 33, 34, 35 and 36 of the report of the Board of Administration, Property Matters, dated April 6th, 1961, be adopted. - CARRIED.

Board of Administration Report dated April 6th, 1961, (Building & Planning Matters) (contid.)

(1) Rezoning Application: Area in Vicinity of Yew Street and Arbutus Street (clause 1)

Moved by Ald. Street, THAT clause 1 of the report of the Board of Administration, Building & Planning Matters, dated April 6th, 1961, respecting rezoning application Yew Street, Arbutus Street, 32nd Avenue and new road, application being made by the Canadian Pacific Railway Company, be adopted.

- CARRIED.

#### Audit: Pacific National Exhibition ν.

A Council Committee comprising Aldermen Adams, Chairman, Atherton, Fredrickson, Rathie and Wilson together with Commissioners Oliver and Sutton Brown, submitted a report dated April 6th, 1961, with regard to Audit re the Pacific National Exhibition and made the following recommendation in connection therewith after consultation with the Corporation Counsel, City Comptroller and Assistant Internal Auditor, Alderman Rathie dissenting:

that the following procedure with respect to opera-tion of the Pacific National Exhibition and audit of its books be approved and that concurrence with this procedure be given by resolution of the Board of the Pacific National Exhibition. "(A)

- (1) That the Pacific National Exhibition appoint as its Auditors the External Auditors of the City.
- (2) That the City's Internal Audit Staff assist the External Auditors in accor-dance with a programme to be drawn up and approved by the External Auditors.
- That the cost of the Auditors, both External and Internal, be borne by the Pacific National Exhibition. (3)
- (4) That the Pacific National Exhibition submit to the City Council Exhibition operating budget for information and its annual capital expenditure budget for approval and submit periodic state-



					in the second		
Board	of	Administration,	April	6.	1961		
S		,		•,	1001	٠	•

## BUILDING & PLANNING MATTERS

# Clerk to the Board: E. Raappana

The Board considered matters pertaining to Building and Planning and submits the following report:

## RECONDENDATIONS:

1. Rezoning Application - Yew St., Arbutus St, 32nd Ave. and new road Canadian Pacific Railway Company

A report dated March 17, 1961 has been received by your Board from the Technical Planning Board advising that applications have been received from Mr. D. Shepard, Manager, Real Estate Department, Canadian Pacific Railway Company, requesting an amendment to the Zoning and Development By-law to rezone Lot 13, Block 92, D.L. 526, situated on the N. W. corner of Arbutus Street and a new road, and Lot 12, Block 93, D.L. 526 is the area bounded by Yew Street, Arbutus Street, 32nd Avenue and a new road, from an RS-1 One Family Dwelling District to a C-1 Commercial District, and Lots 1 - 11 inclusive, Block 93, bounded by Yew Street, Arbutus Street, 32nd Avenue and a new road, and Lot 3 of Block 94, D.L. 526, situated on the N/S of S2nd Avenue between Haggart and Yew Streets from an RS-1 One Family Dwelling District to an RN-1 Multiple Dwelling District, as shown on a prepared plan of resubdivision.

The report recommends that upon receipt of a revised application from the owner, the above described area be rezoned to a CD-1 Comprehensive Development District, subject to prior compliance by the owner with the following condition:

That a plan of subdivision of the significant area is first approved and registered in the Land Registry Office, such plan not to be materially different from Plan 1727B prepared by the Planning Department, dated May, 1954, but to include as part of the commercial site, the area shown therein as a 20' landscape setback and a 50' portion of street.

The report recommends further that the Technical Planning Board shall only authorize the issuance of development permits within this area when the proposed development complies with the following conditions:

#### CONMERCIAL SITES

(1) (a) The site at the Northwest corner of Arbutus Street and the new road (Valley Drive) is to be developed only as a gasoline filling station.

(b) The site on the Southwest corner of Arbutus Street and the new road (Valley Drive) shall be confined to developments listed under Uses No. 1, 2, 3 and 5 - 9 inclusive, in Section 1(a) of the (C-1) Commercial District Schedule (Local) of the Zoning and Development By-law No. 3575.

(c) The Technical Planning Board may impose conditions of development of the commercial sites having regard to the amenity of the adjacent residential properties, such conditions including restriction of signs and advertisements, provision of adequate landscaped areas, and screening.

(d) Such commercial developments shall be limited to a floor space ratio of 1.20 and no building shall exceed two storeys in height.

Section of the section

- Separation - And and a second of

and the second

١

APR 11 1951

. . 17.

- Energy and a proper water the second s and the grant of . Stepfarter Mar Carlos Mark and the second secon and and a second se Second . Alexandre ale states an in the second in the second se Sec. Sec.

Item # 1 Cont'd.

(e) Off-street parking and off-street loading facilities shall be provided on site as set out under Schedule B of the Zoning and Development By-law and generally in compliance with the provisions of Section 12 thereof.

#### APARTMENT SITES

(2) (a) Development of the apartment areas to be generally to the regulations of the (RE-1) District Schedule of the Zoning and Development By-law, but in no case shall any apartment building exceed two storeys in height, with no penthouses or structures on the roof, and no dwelling unit, housekeeping unit or sleeping unit, shall be permitted in the basement.

(b) Off-street parking shall be provided on each site to the approval of the Technical Planning Board, and in no case shall the off-street parking so provided be less than one parking space for each dwelling unit.

(3) Development permits to be conditional on prior approval of the Technical Planning Board, after advice from the Civic Design Panel, and subject to such other conditions as the Technical Planning Board may deem appropriate.

(4) That the Canadian Pacific Railway Company furnish an undertaking satisfactory to the Director of Planning that the electrical and telephone services to the lots in Lot 3, Block 94, D.L. 526 (the strip of land lying immediately south of the park between Yew and Haggart Streets and 32nd Avenue) will be placed underground without expense to the City.

The Technical Planning Board recommends still further that upon receipt of the revised application from Mr. D. P. Shepard, Manager, Real Estate Department, Canadian Pacific Railway Company, that this application be received and referred to a Public Hearing.

RECOMMENDED that the report of the Technical Planning Board be received, and when a revised application has been obtained from the owners to rezone the above-mentioned property from an RS-1 One Family Dwelling District to a CD-1 Comprehensive Development District, such application be referred direct to a Public Hearing together with the views of the Town Planning Commission.

(Copies of the Technical Planning Board's report are supplied to Nembers of Council for their information).

 Rezoning Application - E/S Cambie St. South of 64th Ave. Applicant: City of Vancouver



A report dated March 21, 1961 has been received by your Board from the Technical Planning Board advising that pursuant to the resolution of Council dated hovember 29, 1960, an application has been received from the Supervisor of Property & Insurance requesting an amendment to the Zoning and Development By-law whereby Lots 74 - 78, Ctr. Ptr. D.L. 323 situated on the East side of Cambie Street S. of 64th Avenue, would be removed from an RS-1 One Family Dwelling District to a C-1 Compared to District

\* internet

A CONTRACTOR OF THE

511

From: RS-1 One Family Dwelling District To: CD-1 Comprehensive Development District.

t was noted that the Technical Planning Board and the Town Planning Commission had approved this application subject o the following conditions:

That a plan of subdivision of the significant area is first approved and registered in the Land Registry Office, such plan not to be materially different from Plan 1727B prepared by the Planning Department, dated May, 1954, but to include as part of the commercial site, the area shown therein as a 20° landscape setback and a 50' portion of street.

The Technical Planning Board shall only authorize the issuance of development permits within this area when the proposed development complies sate the fellowing conductions:

#### COMMERCIAL SITES

(1) (a) The site on the Southwest corner of Arbutus Street and the new road (Valley Drive) is to be developed only as a gascline filling station.

(b) The site on the Southwest corner of Arbutus Street and the new road (Valley Drive) shall be confined to developments listed under Uses No.1,2,3 and 5 - 9 inclusive, in Section 1(a) of the (C-1) Commercial District Schedule (Local) of the Zoning and Development Bylaw No.3575.

(c) The Technical Planning Board may impose conditions f development of the commercial sites having regard to the amenity of the adjacent residential properties, such conditions including restriction of signs and advertisements, provision of adequate landscaped areas, and screening.

(d) Such commercial developments shall be limited to a floor space ratio of 1.20 and no building shall exceed two storeys in height.

(e) Off-street parking and off-street loading facilities shall be provided on site as set out under Schedule B of the Zoning and Development Bylaw and generally in compliance with the provisions of Section 12 thereof.

# AFARTMENT SITES

(2) (a) Development of the apartment areas to be <u>generally</u> to the regulations of the (RM-1) District Schedule of the Zoning and Development Bylaw, but in no case shall any apartment building exceed two storeys in height, with no penthouses or structures on the roof, and no dwelling unit, housekeeping unit or sleeping unit, shall be permitted in the basement.

(b) Off-street parking shall be provided on each site to the approval of the Technical Planning Board, and in no case all the off-street parking so provided be less than one arking space for each dwelling unit.

3, Development Permits to be conditional on prior approval of the Technical Planning Board, after advice from the Civic Design Panel, and subject to such other conditions as the Technical Planning Board may deem appropriate.

#### **Building and Planning Matters - (cont'd)**

## Rezoning: Portion of Quilchera Area (Clause 3) (cont'd)

Moved by Ald. Adams,

THAT the revised zoning plan as presented by the Technical Planning Board in a report dated May 11th, 1961, referred to in Board of Administration report of May 11th, 1961, be approved.

Moved in amendment by Ald. Rathie,

**THAT** the zoning plan 1727B be approved with the exception of the small commercial area at the northwest corner of Valley Drive and Arbutus Street, which it is recommended be deleted and the commercially zoned area south of Valley Drive be extended by an equivalent amount.

-Lost.

The amendment having lost, the motion by Alderman Adams was put and Carried.

\* \* \* \* \* \* \* \* \* \* \*

Special Council (Public Hearing) April 17, 1961 Page 6

Moved by Alderman Fredrickson,

THAT this application be referred back to the Technical Planning Board to take into consideration the stated objections by those attending this Public Hearing together with any suggestions which have been offered by the Aldermen and report back to the Council within thirty days.

A recorded vote was called on this motion with the following result:

FOR

#### AGAINST

Alderman Adams Alderman Emery Alderman Fredrickson Alderman Linnell Alderman Moffitt Alderman Atherton Alderman Rathie

As a result the motion was declared

- Carried

\* \* \* \* \* \* \* \* \* \*

Board Of Administration,

Acquier Council, May 16th 1041 . . . . . . . . . . . . . . . . Reports of Committees and Other Matters (cont'd.) Utilities and Airport Matters (cont'd.) (1) Paving of Famp and Apron Area: <u>Airport (Clause 1) - (cont'd.)</u> The Minister also comments with respect to future negatiations with the Government in the event of the Voter: not accepting the latest Government offer for the City's Airport interests. Moved by Ald. Moffit, THAT the foregoing information be received. - Carried. (11) General Report Moved by Ald. Rathie, THAT clauses 2 to 6 inclusive, be adopted. - Carried. (III) Douglas Power Equipment Limited Moved by Ald. Baker. THAT a letter be forwarded to the Douglas Power Equipment Limited expressing thanks to that Company for any efforts it may have expended and to the degree that the Company has been responsible in causing a reduction in the tender prices received this year for the supply to the City of Mercury Vapour Street Lighting Luminaires. - Carried. Harbours, Industries and Parks Matters Moved by Ald. Linnell, THAT this report be adopted. - Carried. Building & Planning Matters (1) General Report Moved by Aid. Adams, That clauses 1 and 2 of this report be adopted. - Carried. (ii) Rezoning: Portion of Quilchena Area (Clause 3) The Board of Administration reported upon reports received The Board of Administration reported upon reports received from the Town Planning Commission and Technical Planning Board respecting rezoning application for a portion of the Quilchera area from an RS-1 One Family Dwelling District to a CD-1 Competer-sive Development District which application, when considered at a Public Hearing on April 17th, 1961, was referred back to the Technical Planning Board for report. The Board sets out the present oficier of the Town Planning Commission and the Technical Planning Boardty latest suggestions. latest suggestions. 

) į

Printers Committee and Other Matters (contid.) Eul (1rg & Flarring Matters + (contid.) 11. Rezoning: Pontion of Quilobera Area (Clause 3) (contid) Mosd by Ald. Anams, THAT the revised zoning plan as presented by the Technical Flarming Bears in a report dated May 11th, 1961, referred to in Fears of Administration report of May 11th, 1961, be approved. Moves in americment by Al., Rathie, That the Coning Flam 1727B be approved with the exception of the small commercial area at the northwest corner of Valley Drive and Arbutu. Street, which it is recommended be deleted and the commercially zoner area south of Valley Drive be extended by an -Lost. The ameroment having lost, the motion by Alderman Alignet was put and Carried. Fire, Public and Traffic Matters Mower for Aug. Pathie, THAT this report be received. - Carried. <u>Flist e Matterc</u> 1) <u>Berkman Petert</u> (Clause 1) Moved by Ald. Wilcon, THAT clause 1 of this report be adopted after adding the follok**ing:** "and the Organization be advised further, one of the four tag days granted throughout the year, is "Foppy Day", which is in aid of veterans." - Carried. 11) Grand: E.C. Amateur Sports Council (Clause 2) The Board of Administration submitted to Council for Differention a request from the B.C. Amateur Sports Council that the City francfer the sum of \$3,865.00 remaining in the Erifish Empire Games fund to the Organization. Moved by Als. Rathie, THAT this request be received. - Carried. iii) U.B.C.M. Convention: Appriment of Delegates (Clause 3) The Board of Administration submitted to Council for

9

Ĵ.

「おうち」の「「「「「「「「」」」」」

したちたこ

The Board of Administration submitted to Council for Dersideration a communication from the Union of B.C. Municipalities advising the 1961 Annual Convention will be held in Vernon, B.C., September 27th to 29th, inclusive, and reference is made to the registration of belegates and that resolutions to the Convention will be received up to and including July 28th, 1961. It is mentioned also, that a peries of Civil Defence 'emonstrations will follow the Convention and pelegates are urged to remain the extra day to take in these demonstrations.

3. Rezoning - Portion of Quilchena Area

A report dated May 9, 1961 has been received by your Board from the Town Planning Commission with respect to the rezoning application for a portion of the Quilchena area from an RS-1 One Family Dwelling District to a CD-1 Comprehensive Development District which Council, at a Public Hearing on April 17, 1961 referred back to the Technical Planning Board for report back within 30 days. f

ſ

The Town Planning Commission was represented at the Public Hearing and is of the opinion that the arguments presented against the rezoning are not valid for the following reasons;

The garden type of multiple dwellings proposed would be only two storeys in height and would have a floor space ratio of only 0.45.

Some commercial zoning is needed in this area, but the Town Planning Commission would agree that it be restricted to the south side of Valley Drive on Arbutus Street.

The Town Planning Commission re-affirms its former recommendation that the zoning shown on Plan 1727B be approved, with the exception of the small commercial area at the north-west corner of Valley Drive and Arbutus Street which it is recommended be deleted and the commercially zoned area south of Valley Drive be extended by an equivalent amount.

The Technical Planning Board in a report dated May 11, 1961 suggests that the best adjustment to the rezoning and development in this area would be as follows:

# RELATIVE TO APARTMENT SITES

The proposed low density garden type apartment along the north side of 32nd Avenue in Lot 3, Block 94, D.L. 526, be not rezoned to a CD-1 Comprehensive Development District, but remain as an RS-1 One Family Dwelling District to be subdivided into suitable lots for one family dwelling use with the lane at the rear for utilities and to service the said lots.

# RELATIVE TO LOCAL COMMERCIAL AREA

(1) That the local shopping area of approximately one acre be provided at the S/W Corner of Valley Drive and Arbutus Street.

(2) The original commercial site at the N/W Corner of Valley Drive and Arbutus Street be not rezoned to a CD-1 Comprehensive Development District, but remain as an RS-1 One Family Dwelling

# PROPERTY TO BE REZONED

The area bounded by a new road (Valley Drive) on the North, 32nd Avenue on the South, Arbutus Street on the East, and Yew Street on the West, is to be rezoned from an RS-1 One Family Dwelling District to a CD-1 Comprehensive Development District, subject to prior compliance by the owners to the following condition:

That a plan of subdivision is to be first submitted and approved, and registered in the Land Registry Office, such subdivision plan providing approximately a one acre site on the S/W corner of Valley Drive and Arbutus Street for connercial development and the remainder of the block to be subdivided into sites of approximately one-half acre.

i chi 🗰 👳 :

39

-

j, ŗÌ,

and the transfer of the second

## Item # 3 Cont'd.

e h**i t**ege pi cata

In dealing with the development of this area, the Technical Planning Board will only authorize the issuance of Development Permits when the proposed development complies with the following

## COMMERCIAL SITE

(a) The commercial site on the S/W corner of Arbutus Street and the new road (Valley Drive) shall be confined to developments listed under Uses 1 - 9 inclusive in Section 1(a) of the C-1 Commercial District Schedule (Local) of Zoning and Development By-law No. 3575. However, only one gasoline filling station shall be permitted in this commercial area.

The Technical Planning Board may impose conditions of **(b)** development of the commercial sites having regard to the amenity of the adjacent residential properties, such conditions including restriction of signs and advertisements, provision of adequate landscaped areas, and screening.

(c) Such commercial developments shall be limited to a floor space ratio of 1.20 and no building shall exceed two storeys in height.

(d) Off-street parking and off-street loading facilities shall be provided on site as set out under Schedule B of the Zoning and Development By-law and generally in compliance with the provisions of Section 12 thereof.

#### APARTMENT SITES

at a state of the second se

(1) (a) Development of the apartment areas to be generally to the regulations of the (RM-1) District Schedule of the Zoring and Development By-law, but in no case shall any apartment building exceed two storeys in height, with no penthouses or structures on the roof, and no dwelling unit, housekeeping unit or sleeping unit shall be permitted in the basement.

(b) Off-street parking shall be provided on each site to the approval of the Technical Planning Board, and in no case shall the off-street parking so provided be less than one parking space for each dwelling unit.

(2) Development Permits to be conditional on prior approval of the Technical Planning Board, after advice from the Civic Design Panel, and subject to such other conditions as the Technical Planning Board may deem appropriate.

Your Board submits the reports of the Technical Planning Board and the Town Planning Commission for the consideration of Council.

(Copies of the Town Planning Commission and Technical Planning Board reports are distributed to Members of Council for information.)

. . . . . . .

17 - 18 No. 7 - 17

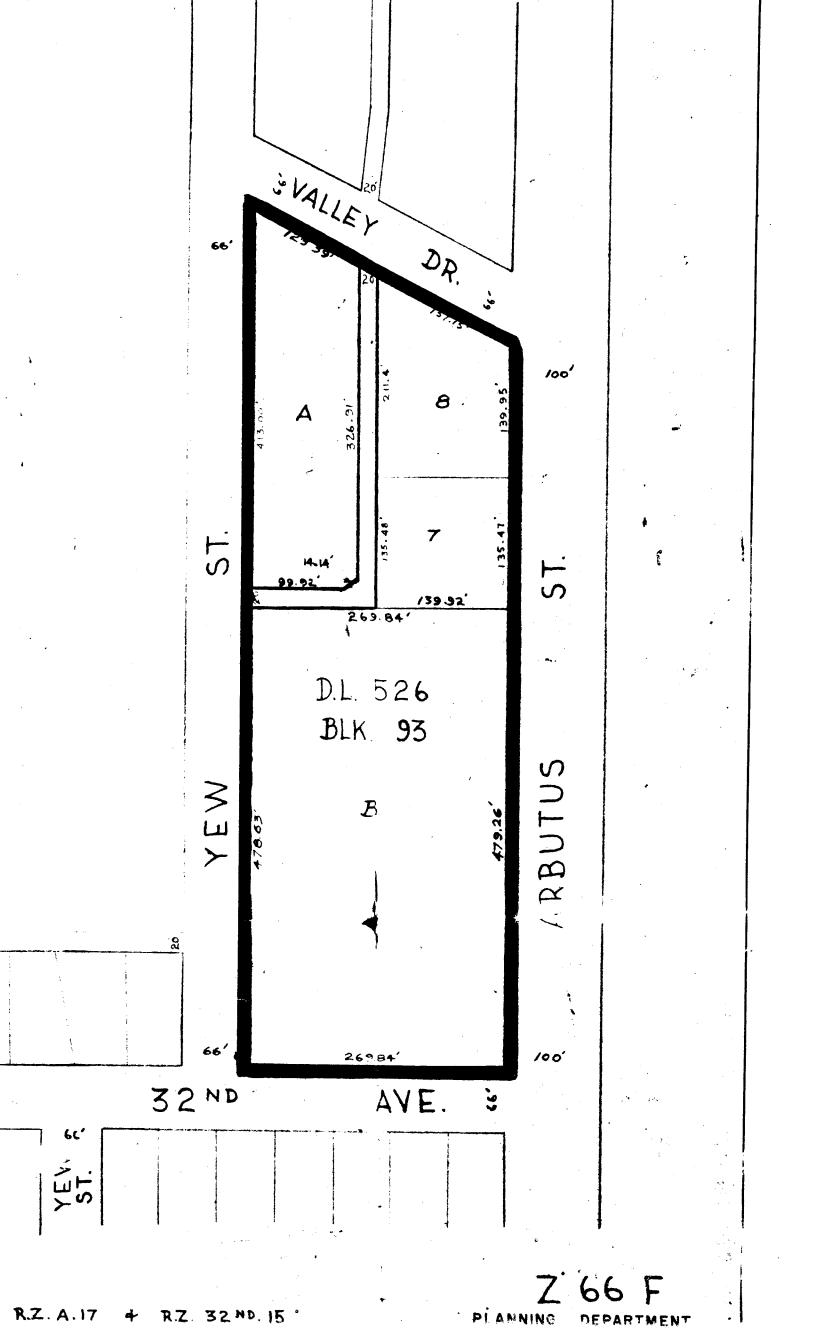
ŝ.

## **Apartment Sites**

- (1) (a) Development of the apartment areas to be **generally** to the regulations of the (RM-1) District Schedule of the Zoning and Development By-law, but in no case shall any apartment building exceed two storeys in height, with no penthouses or structures on the roof, and no dwelling unit, housekeeping unit or sleeping unit shall be permitted in the basement.
  - (b) Off-street Parking shall be provided on each site to the approval of the Technical Planning Board and in no case shall the off-street parking so provided be less than one parking space for each dwelling unit.
- (2) Development permits to be conditional on prior approval of the Technical Planning Board, after advice from the Civic Design Panel, and subject to such other conditions as the Technical Planning Board may deem appropriate.

Your Board submits the reports of the Technical Planning Board and the Town Planning Commission for the consideration of Council.

(Copies of the Town Planning Commission and Technical Planning board reports are distributed to Members of Council for Information.)



City Solicitor

AREA BOUNDED BY 32ND, YEW, VALLEY DRIVE AND ARBUTUS

#26. RZ.32. 15

BY-LAW NO. 1078

A By-law to amend By-law No. 3575 being the Zonirg and Development By-law.

THE COUNCIL OF THE CITY OF VANCOUVER in open meeting assembled, enacts as follows:

The Plan attached to and forming an integral part of By-law No. 3575 and designated as the "Zoning District Plan" and marked as Schedule "D" to said By-law is hereby amended according to the plan marginally numbered Z-66-F annexed to this By-law and marked as Schedule "D" hereto, and in accordance with the explanatory legend, notations, references and boundaries designated, described, delimited and specified in particularity shown upon said plan annexed hereto; and the various boundaries and districts shown upon the plan hereto annexed respectively are an amendment of and in substitution for the respective districts, designated and marked on said Schedule "D" of said By-law No. 3575 insofar as the same are changed, modified or varied thereby, and the said Schedule "D" annexed to said By-law No. 3575 shall be deemed to be and is hereby declared to be amended accordingly and the said Schedule "D" attached to/ this By-law is hereby declared to be and shall form 'an integral part of said plan marked as Schedule "D" to said By-law No. 3575, as if originally incorporated therein, and shall be interpreted accordingly.

2.

1.

This By-law shall come into force and take effect on and after the date of the final passing hereof.

DONE AND PASSED in open Council this 7th day of November 1963.

(sgd) Ald. M.E. Linnell

ACTING MAYOR

(sgd) R. Thompson

CITY CLERK

This By-law received: 1st Reading - November 7, 1963 2nd Reading - November 7, 1963 3rd Reading - November 7, 1963

(sgd) R. Thompson

CITY CLERK

I hereby certify that the foregoing is a correct copy of a By-law duly passed by the Council of the City of Vancouver on the 7th day of November, 1963, and numbered 4078.

Phang CITY CLEPK

# 26 BY-LAW No. 4018 BEING A BY-LAW TO BEING THE ZONING & DEVEL No. 3575 The Area shown below outlined in Red is rezoned from (RS-1) One Family to (CD-1) Comprehensive Development District. S VALLE 66' Α 1.6.75 T S H 14.14 D.L. BLI Y E W +78.63